
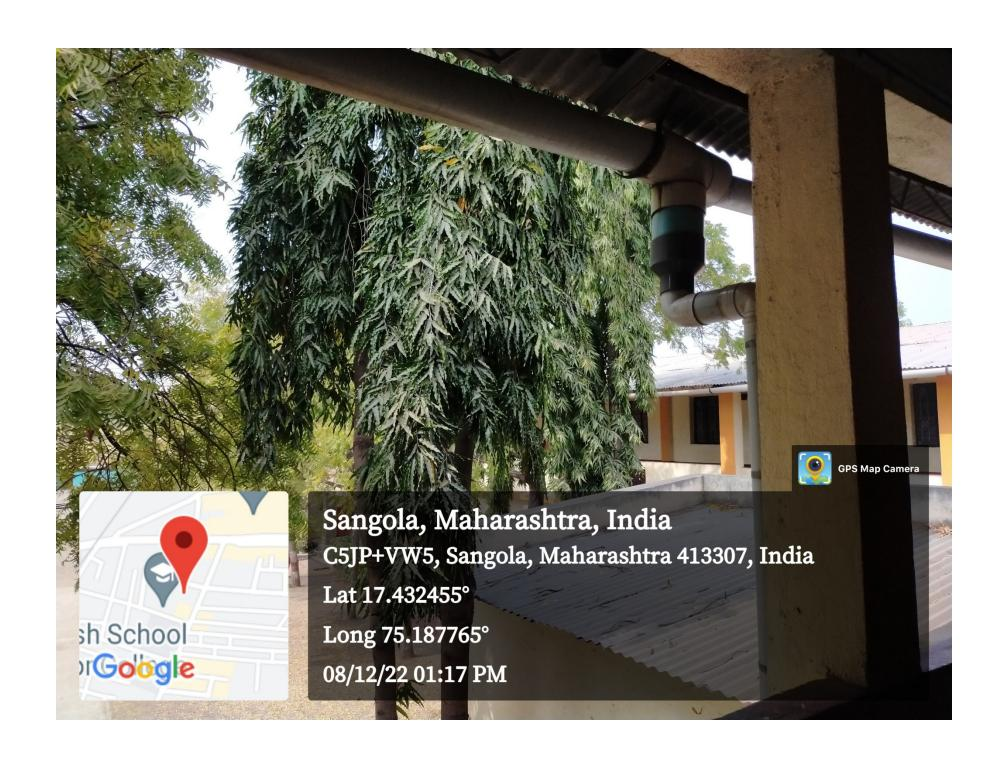
# Criterion 7 Environmental Consciousness and sustainability Metric no. 7.1.4: Water conservation facilities available in the institution







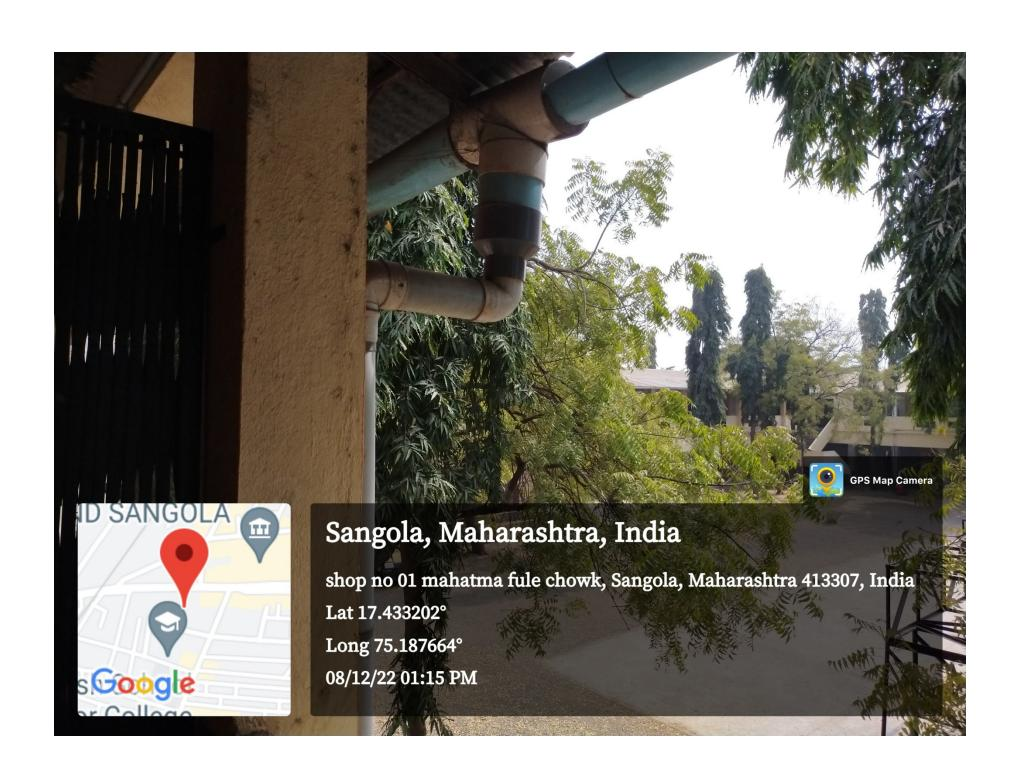


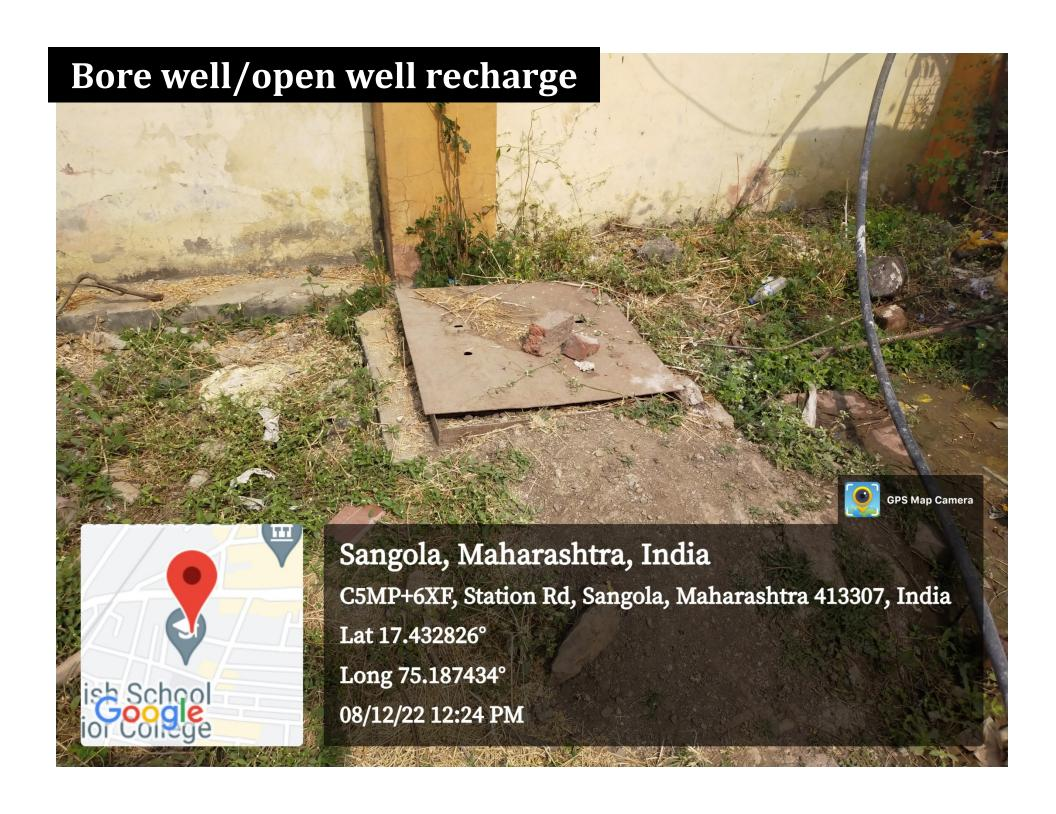






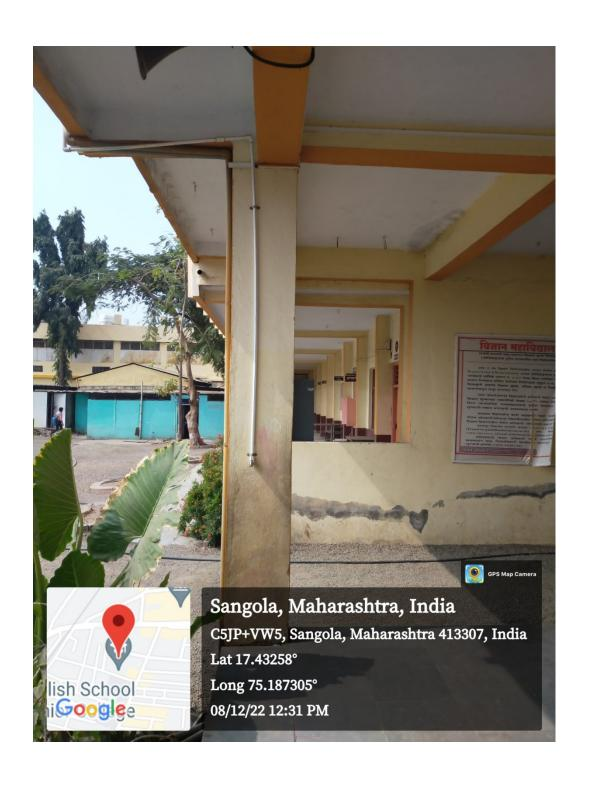







## **Construction of tanks and bunds** · DRINKING WATER · GPS Map Camera Sangola, Maharashtra, India C5MP+6XF, Station Rd, Sangola, Maharashtra 413307, India Lat 17.432805° Long 75.187224° 08/12/22 01:07 PM






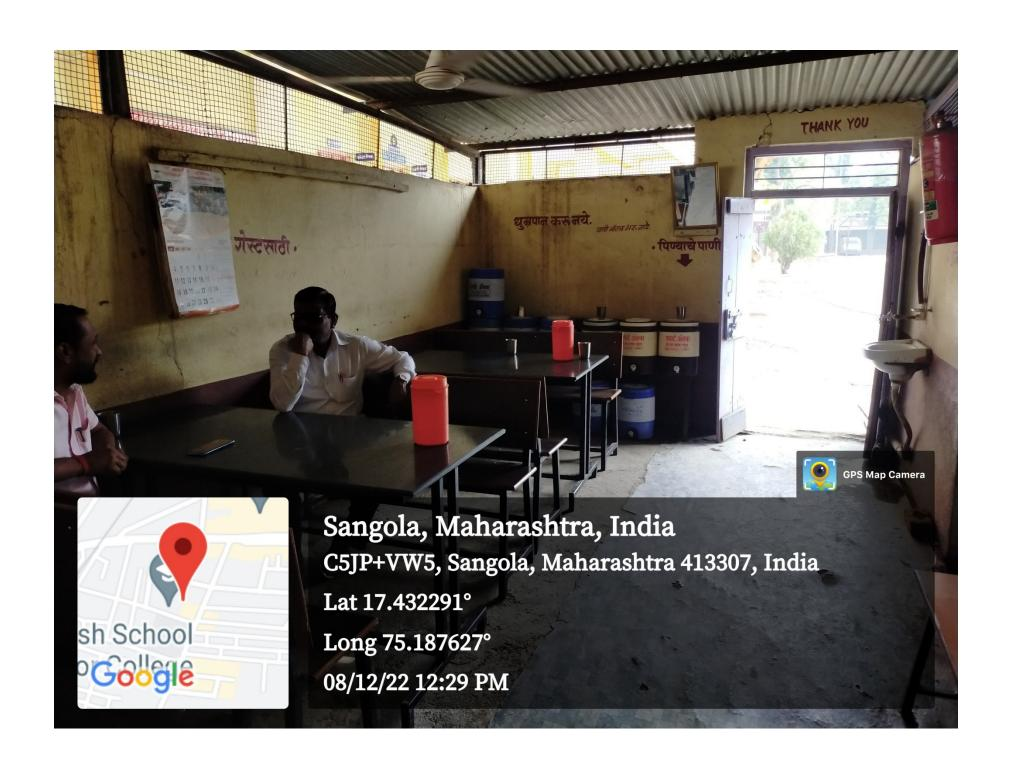












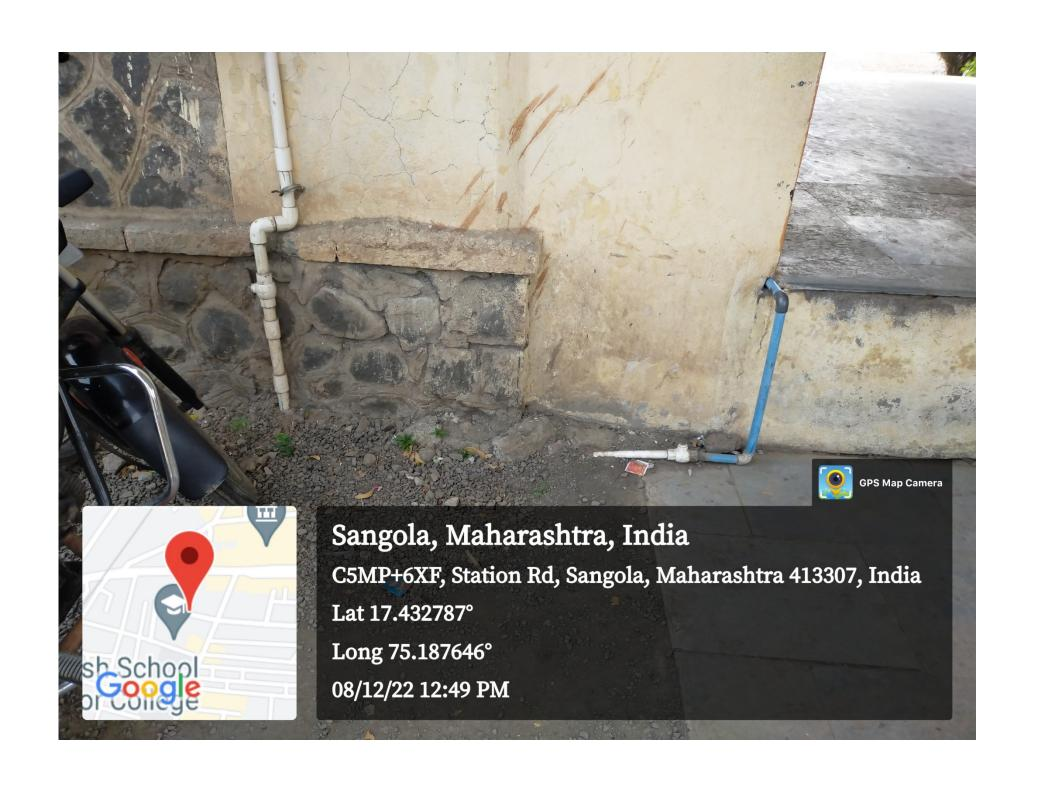














#### **Third Floor (Terrace)**

- 4: Main water tank no. 3
- 6. RO water tank
- 7. RO waste water tank

#### **Second Floor**

5: RO water plant

#### **Ground Floor**

- 1: Sangola Corporation water supply
- 2. Main water tank no. 1
- 3. Main water tank no. 2

### Water distribution system in campus

