

# 4.1.1 - The Institution has adequate infrastructure and physical facilities for teaching- learning.

viz., classrooms, laboratories, computing equipment etc.-2021-22

# **Documents**

# Dimensions and Geotagged Photos Classrooms, Laboratories, Classes

4.1.1 The institution has adequate facilities for teaching-learning, viz., classrooms, laboratories, computing equipment, etc.

Physical Facilities: -

			Measurement		10000
Sr.No.	Facility	Room No.	Length (Meter)	Breadth (Meter)	Total Area (Sq. Meter
		9	7.10	6.90	48.99
	Classroom	26	6.45	5.40	34.87
		44	11.10	7.70	85:47
		45	7.70	15.70	120.89
		24	7.10	7.70	54.67
		26	6.\$0	7.70	\$2.36
		48.	6.80	7.70	52.36
		49	8.80	9.55	84.04
		5.2	13.68	7.0	45.7
		55	11.60	7.0	81.2
		56	9.30	7.0	65.1
		63	7.10	6.50	46-15
		64	7.10	6.50	46.15
		65	7.10	4,90	34.79
		66	7.10	4.90	34.79
		67	7.10	4.75	33.72
		68	7:10	4,75	33.72
	A REAL PROPERTY.	69	11.30	7.0	77:7
2	Library	E.	5,40	15,30	\$2.62
		2	4.60	6.40	29.44
		3	4.60	6.40	29.44
		4	4.60	6.40	29.44

Acting Principal Vidnyan Malassishalaya Sangola Tal Sengola Dist Solapar

	1	8	2:10	6.90	48,99
	Laboratory				
	Computer Science	37.	7.10	6,90	48.99
		18	7,10	6.90	48.99
		39	7,10	6.90	48.99
		40	7.10	6.90	48.99
		43	7.10	7,25	51:47
Ge	Geography	49	8.80	9,55	84.04
		4.K	6.80	7.70	52.36
	Physics	50	4.10	7.0	28.7
		51	16.00	7.0	112
	Botany	52	13.00	7.0	95.2
		53	5.70	7.0	39.9
	Zoology	54	5.80	7.0	40.6
		55.	11.60	7.0	81.2
		20	8.50	9,20	79.2
	Chemistry	23	6.45	5,70	23.86
		70	15.05	9:20	138.46
	Statistics	46	6.45	7.40	47,73
	Mathematics	47	6.45	7.48	47:73
4	Principal Cabia	10 & 11	7.10	6.90	48.99
<b>3</b> .:	Ladies Room	05	3.60	7,70	27.72
		06	3.60	7.70	27.72
6	NSS Room	07	7.10	6.90	43.99
	Staffroom	3/3	7.10	4.60	34.08
3/		42	7.10	7.50	53.25
8	Gymkhana	15	6.55	7.50	49.12
0	NAAC Room	41	7.10	4.20	29.82

Acting Principal Vidnyan Malawidyahaya, Sangola Tal Sangola Diar Solapur

Scanned by CamScanner

10	Auditorium	62	7.10	14.00	99.4
11	Water Purifier Room		2.85	2.25	6,41
12	Guest Room	14	4.00	6.95	27.8
13	Toilets	06 A	5.20	26.30	136.76
14	Office	14	7.10	9.70	68.87
15	NCC Room		2.85	2.25	6,41

Acting Principal Vidoyan Mahnuwiyobuya Sangola Tal Sangola Dist Solapur


# Scanned by CamScanner

# Zoology Laboratory-I

Sangola, Maharashtra, India C5JQ+R67, Vasud Road, Kadlas Naka, Sangola, Maharashtra 413307, India Lat 17.432328° Long 75.187775° 17/12/22 08:47 AM GMT +05:30

200g

# **Electronics Laboratory**



1.0.1

开始的

17

Sangola, Maharashtra, India C5MP+6XF, Station Rd, Sangola, Maharashtra 413307, India Lat 17.432883° Long 75.187197° 17/12/22 10:01 AM GMT +05:30

# Zoology Laboratory-II

000000

200gle

15

Sangola, Maharashtra, India C5JP+VW5, Sangola, Maharashtra 413307, India Lat 17.43235° Long 75.187762° 17/12/22 08:47 AM GMT +05:30

ihh-

# Zoology Staffroom

DE

💽 GPS Map Camera

Sangola, Maharashtra, India C5JQ+R67, Vasud Road, Kadlas Naka, Sangola, Maharashtra 413307, India Lat 17.432339° Long 75.187782° 17/12/22 08:49 AM GMT +05:30


oogle

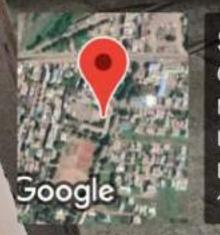
# Botany Laboratory-I

Sangola, Maharashtra, India C5JQ+R67, Vasud Road, Kadlas Naka, Sangola, Maharashtra 413307, India Lat 17.43233° Long 75.187785° 17/12/22 08:51 AM GMT +05:30

7000

#### **Department of Botany**





Sangola, Maharashtra, India C5JQ+R67, Vasud Road, Kadlas Naka, Sangola, Maharashtra 413307, India Lat 17.432343° Long 75.187785° 17/12/22 08:52 AM GMT +05:30

# **Botany Laboratory-II**

-

2000le

Sangola, Maharashtra, India C5MP+6XF, Station Rd, Sangola, Maharashtra 413307, India Lat 17.432676° Long 75.187312° 17/12/22 09:34 AM GMT +05:30

#### **Physics Main Laboratory**



Sangola, Maharashtra, India C5JQ+R67, Vasud Road, Kadlas Naka, Sangola, Maharashtra 413307, India Lat 17.432349° Long 75.187803° 17/12/22 09:34 AM GMT +05:30

THE LEWIS

# Physics staffroom

000

Sangola, Maharashtra, India C5JP+VW5, Sangola, Maharashtra 413307, India Lat 17.432491° Long 75.187827° 17/12/22 09:35 AM GMT +05:30

# **Physics Dark Room**

Sangola, Maharashtra, India C5JP+VW5, Sangola, Maharashtra 413307, India Lat 17.432516° Long 75.187755° 17/12/22 09:36 AM GMT +05:30

000

# **Geography Department**

Sangola, Maharashtra, India C5JP+VW5, Sangola, Maharashtra 413307, India Lat 17.432518° Long 75.187762° 17/12/22 09:37 AM GMT +05:30

#### **Geography Laboratory**

Sangola, Maharashtra, India C5JP+VW5, Sangola, Maharashtra 413307, India Lat 17.432514° Long 75.187761° 17/12/22 09:38 AM GMT +05:30

Joogle

# Physics Lab III



#### **Mathematics Staffroom**

Sangola, Maharashtra, India C5MQ+388, Kadlas Naka, Sangola, Maharashtra 413307, India Lat 17.432776° Long 75.188178° 17/12/22 09:55 AM GMT +05:30

000

Mathematics Lab and classroom

GPS Map Camera



Sangola, Maharashtra, India C5JP+VW5, Sangola, Maharashtra 413307, India Lat 17.432539° Long 75.1876° 17/12/22 09:55 AM GMT +05:30

#### **Statistics Lab-I**

Sangola, Maharashtra, India C5JP+VW5, Sangola, Maharashtra 413307, India Lat 17.432539° Long 75.1876° 17/12/22 09:56 AM GMT +05:30

Google

#### **Statistics Lab-II**

🧕 GPS Map Camera

Sangola, Maharashtra, India C5JP+VW5, Sangola, Maharashtra 413307, India Lat 17.432608° Long 75.187508° 17/12/22 09:56 AM GMT +05:30

pogle

🧕 GPS Map Camera

Sangola, Maharashtra, India C5MP+6XF, Station Rd, Sangola, Maharashtra 413307, India Lat 17.432676° Long 75.187329° 17/12/22 09:57 AM GMT +05:30

000

Sangola, Maharashtra, India C5MP+6XF, Station Rd, Sangola, Maharashtra 413307, India Lat 17.432837° Long 75.18756° 17/12/22 09:58 AM GMT +05:30

ooal

#### Computer Science Lab-I

GPS Map Camera

Sangola, Maharashtra, India C5MP+6XF, Station Rd, Sangola, Maharashtra 413307, India Lat 17.432701° Long 75.187382° 17/12/22 09:59 AM GMT +05:30

300g

#### **Computer Science Staffroom and Placement cell**

Sangola, Maharashtra, India C5MP+6XF, Station Rd, Sangola, Maharashtra 413307, Lat 17.432702° Long 75.187337°

🧕 GPS Map Camera

17/12/22 10:00 AM GMT +05:30

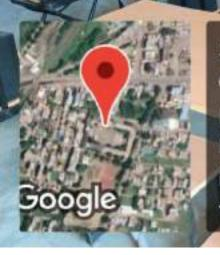
620

8

Google

India


# Computer Science Lab II



Sangola, Maharashtra, India C5MP+6XF, Station Rd, Sangola, Maharashtra 413307, India Lat 17.432669° Long 75.187326° 17/12/22 10:00 AM GMT +05:30

Computer Science Lab III

🗿 GPS Map Camera

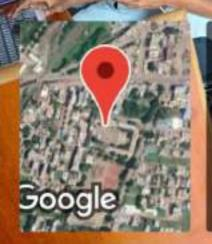


Sangola, Maharashtra, India C5MP+6XF, Station Rd, Sangola, Maharashtra 413307, India Lat 17.43287° Long 75.187151° 17/12/22 10:01 AM GMT +05:30

#### Computer Science Lab VI

🧕 GPS Map Camera

SHIEN.

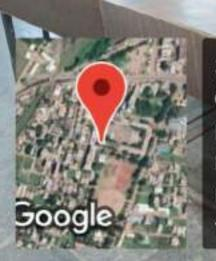


Sangola, Maharashtra, India C5MP+6XF, Station Rd, Sangola, Maharashtra 413307, India Lat 17.43266° Long 75.187253° 17/12/22 10:02 AM GMT +05:30

# Multipurpose Hall

Sangola, Maharashtra, India C5MP+6XF, Station Rd, Sangola, Maharashtra 413307, India Lat 17.432867° Long 75.187212° 17/12/22 10:03 AM GMT +05:30

- Allenn



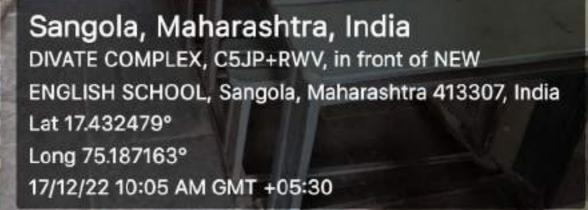
Sangola, Maharashtra, India C5JP+RPR, Shivaji Nagar - Datta Nagar Rd, Sangola, Maharashtra 413307, India Lat 17.432272° Long 75.186886° 17/12/22 10:04 AM GMT +05:30

200gle

👰 GPS Map Camera


Sangola, Maharashtra, India C5JP+FGC, Sangola, Maharashtra 413307, India Lat 17.431683° Long 75.186406° 17/12/22 10:05 AM GMT +05:30

Joogle





#### Classroom no 67



Sangola, Maharashtra, India DIVATE COMPLEX, C5JP+RWV, in front of NEW ENGLISH SCHOOL, Sangola, Maharashtra 413307, India Lat 17.432491° Long 75.187218° 17/12/22 10:06 AM GMT +05:30

Sangola, Maharashtra, India shop no 01 mahatma fule chowk, Sangola, Maharashtra 413307, India Lat 17.432902° Long 75.187695°

GPS Map Camera

17/12/22 10:08 AM GMT +05:30

1.11

00

Sangola, Maharashtra, India C5MP+6XF, Station Rd, Sangola, Maharashtra 413307, India Lat 17.432792° Long 75.187534° 17/12/22 10:09 AM GMT +05:30

### History reserach centre and Classroom

**TOPHO** 

in the

2000

gree

ताजः महाल

कुतुबमित्तार



# History Staffroom

栏 💽 GPS Map Camera



Sangola, Maharashtra, India C5MP+6XF, Station Rd, Sangola, Maharashtra 413307, India

Lat 17.43287° Long 75.187145°

17/12/22 10:11 AM GMT +05:30

# **English Department**



Sangola, Maharashtra, India C5MP+6XF, Station Rd, Sangola, Maharashtra 413307, India Lat 17.43287° Long 75.187145° 17/12/22 10:12 AM GMT +05:30

👰 GPS Map Camera

### **English Classroom**

oogle

🧕 GPS Map Camera

Sangola, Maharashtra, India C5MP+6XF, Station Rd, Sangola, Maharashtra 413307, India Lat 17.432811° Long 75.187137° 17/12/22 10:12 AM GMT +05:30

# English Language Laboratory



Principal Cabin



# Administrative Office



### Staff Room

💽 GPS Map Camera

Sangola, Maharashtra, India C5MP+6XF, Station Rd, Sangola, Maharashtra 413307, India Lat 17.432668° Long 75.187593° 17/12/22 10:16 AM GMT +05:30

000

#### Classroom No -16

Google

Sangola, Maharashtra, India C5JP+VW5, Sangola, Maharashtra 413307, India Lat 17.432424° Long 75.18755° 17/12/22 10:18 AM GMT +05:30

💽 GPS Map Camera

#### Classroom No-18

Sangola, Maharashtra, India C5JP+VW5, Sangola, Maharashtra 413307, India Lat 17.432506° Long 75.187771° 17/12/22 10:19 AM GMT +05:30

💽 GPS Map Camera

#### Classroom No 18

Sangola, Maharashtra, India C5JP+VW5, Sangola, Maharashtra 413307, India Lat 17.432506° Long 75.187771° 17/12/22 10:19 AM GMT +05:30

💽 GPS Map Camera

# Physical Chemistry Laboratory





Sangola, Maharashtra, India C5JP+VW5, Sangola, Maharashtra 413307, India Lat 17.432516° Long 75.187767° 17/12/22 10:20 AM GMT +05:30

### **Physical Chemistry Laboratory**

000

🧕 GPS Map Camera

tall

Sangola, Maharashtra, India C5JP+VW5, Sangola, Maharashtra 413307, India Lat 17.432525° Long 75.187765° 17/12/22 10:20 AM GMT +05:30

# **Chemistry Laboratory I**



Sangola, Maharashtra, India C5JP+VW5, Sangola, Maharashtra 413307, India Lat 17.432525° Long 75.187765° 17/12/22 10:21 AM GMT +05:30

🧕 GPS Map Camera

# Chemistry Laboratory II

🧕 GPS Map Camera

Sangola, Maharashtra, India C5JP+VW5, Sangola, Maharashtra 413307, India Lat 17.432508° Long 75.187779° 17/12/22 10:22 AM GMT +05:30

010

#### Chemistry Chemical store room

10 80

oogle

Sangola, Maharashtra, India C5JP+VW5, Sangola, Maharashtra 413307, India Lat 17.432498° Long 75.187794° 17/12/22 10:24 AM GMT +05:30

GPS Map Camera

# Chemistry staffroom

🧕 GPS Map Camera

Sangola, Maharashtra, India C5JQ+W8C, Vasud Road, Kadlas Naka, Sangola, Maharashtra 413307, India Lat 17.432512° Long 75.18776° 17/12/22 10:26 AM GMT +05:30

Google